

Local History on Indyreads

Local Studies Librarians Meeting, Parramatta Library, 24 March 2023


Presenter: John MacRitchie, Librarian Local Studies, Georges River

Background

Council's mission to better engage with our diverse community.

Our wish to exploit under-used publications in the Library's Local Studies collection.

Can we bring local material to a wider audience?





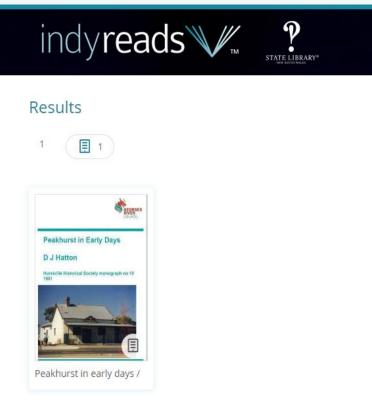
Goals

To make available out-of-print works of interest about the Georges River area.

To exploit the State Library's Indyreads platform to achieve wide potential readership.

To boost statistics.

To open access to neglected but useful items.





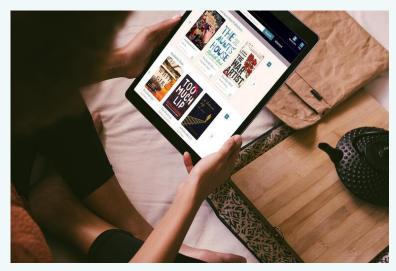
What is Indyreads?



Indyreads is an eContent management platform which circulates digital titles to library cardholders.

It allows public libraries to operate as aggregators of locally important content.

Digitised books, manuscripts, ephemera, oral histories, music and video content from participating public libraries' local studies collections can be uploaded onto the platform at no cost.





Example


Published 1981.

Author deceased, commissioning Society now defunct.

Never reprinted.

Unappealing typescript format, no illustrations or footnoting.

But - good quality information.



Kajor George Johnston had been granted land on the upper reaches of George's River, at the present Georges Hall. But on the lower reaches, the only visitors were in scall ships. They gathered shells for burning to produce lime for mortar for the hulidings of Sydney,

hence Line Kiln Bay; and they carried off timber from the forests of it. George for the building of boats, wharves and buildings of the settlement at Sydney.

NRS. HANNAH LAYCOCK

The first land grant in the St. George area was on 11 August, 1804, when Ers. Hannah Laycock was granted 500 acres which she called "Kings Grove Farm" in honour of Governor King. Several small grants were made adjacent to her farm, and then the Townson brothers, John and Robert, in 1808 and 1809, together received almost 4,000 acres, extending from the present Boundary Road, Mortdale, to Freddy's Road, Bexley. The line of the present King George's Road, divided their largest grants. Both the Townsons complained to the Governors about the unsuitability of their land for cultivation or grazing. Robert Townson's original grant totalled 2,405 acres and extended to Riverwood and Oatley districts, but because this land was covered with wood and unfit for sheep, he exchanged 800 acres of it for 1,000 acres at Minto, where he built his home "Varro Ville".

The lack of easy access to the area was a deterrent to further grants for some years. The lower reaches of Cock's River were difficult to cross and fords were made on the upper reaches. The route to Sydney was initially via Campsic to Parramatta Road, and later via Enfield to Liverpool Road. "Several bush tracks led to the farms lying between George's and Cook's rivers; on Salt Pan Creek and on the upper part of George's River, and further into the wild country to the South". So the farms were clustered around the hoad of Salt Pan Creck and the present day Lakemba. With the establishment of a punt across Cock's River at Canterbury in 1833, there was a saving of six miles to Sydney and the building of the dam at Cock's River in 1839 provided a road crossing directly into the St. George area.



Format

Standard template.

Council logo and corporate colours. Acknowledgment of Country.

A4 format PDFs

Opportunity to augment with photos, footnotes and occasional corrections.

Memories of Hurstville

Dr Edward MacMahon Interviewed by Margaret Murphy, 23 March 15



Hurstville: Reminiscences of the 1920s

ORGES

A D Smeaton

Hurstville Historical Society monograph no 12. 1981



Mr Oatley, the Celebrated Watchmaker, Mr Lycett, Artist to Major General Macquarie, and Mary Stokes. By D J Hatton



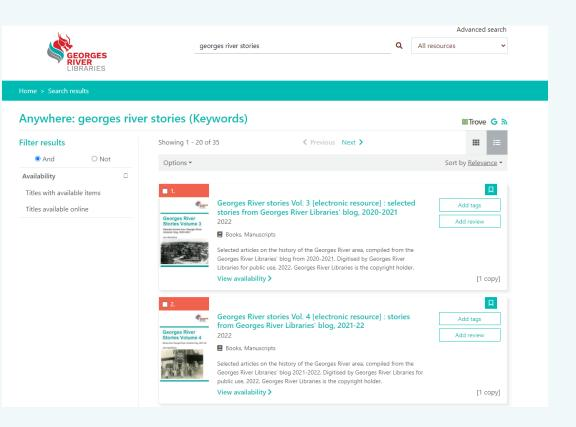


Cataloguing

Items as shown in our Spydus catalogue.

Links to an option to borrow the item.

Documents upload as PDFs, some original cataloguing required.





Borrowing

Just arrived





Memories of Hurstville, Phil Paul

Dick Swanton : Post-war Hurstville

Peakhurst in early days

STORGES RIVER

Peakhurst in Early Days

Hurstville Historical Society monograph no 10

D J Hatton

Penshurst in early days

Penshurst in Early Days

Murshills Wateriest Society monograph on 11

D J Hatton



Dr Edward MacMahon Intervened by Margaret March, 23 March 1984



SECREGES RIVER

Memories of Hurstville, Dr Edward MacMa



Shops and businesses in

Georges River area



Shops and Businesses in Georges River area, 1947 Extracted from Wise's Business Directory

Extracted from Wise's Business Directory

Shops and businesses in

Georges River area





Kogarah Roll of

Honour WWI

Kogarah Roll of Honour WWI

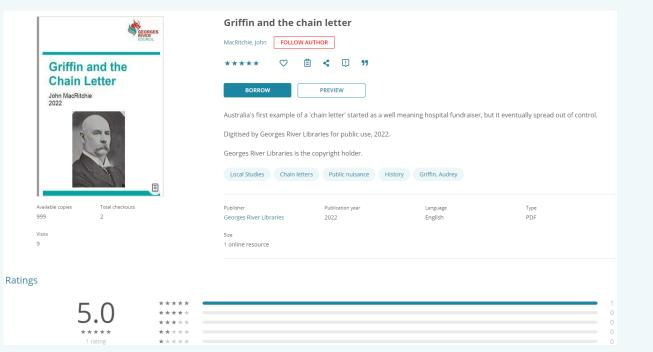
GEORGES RIVER COUNCIL

Review, rating

Possible to add a rating.

Review comments.

Option to 'follow author'.





Contact Us

Email: localstudies@georgesriver.nsw.gov.au

We Are Georges River website: https://georgesriver.stqry.app/

Connected to Culture App: on App Store and Google Play



